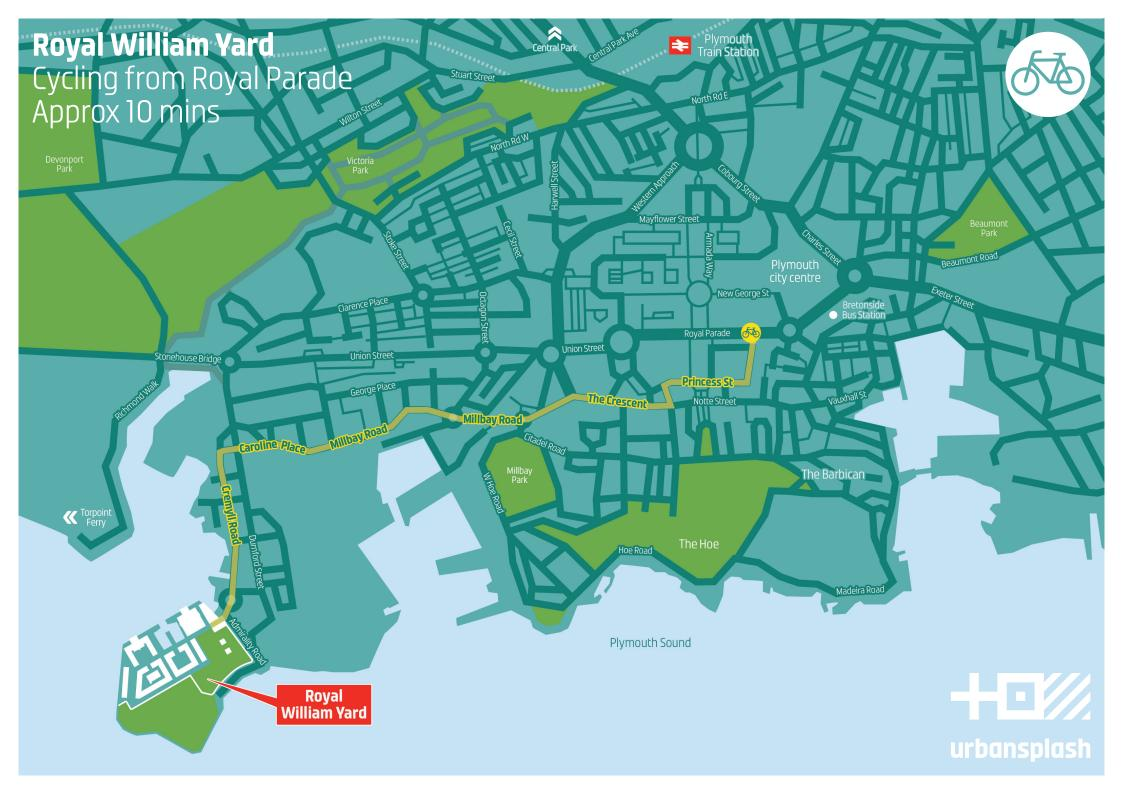
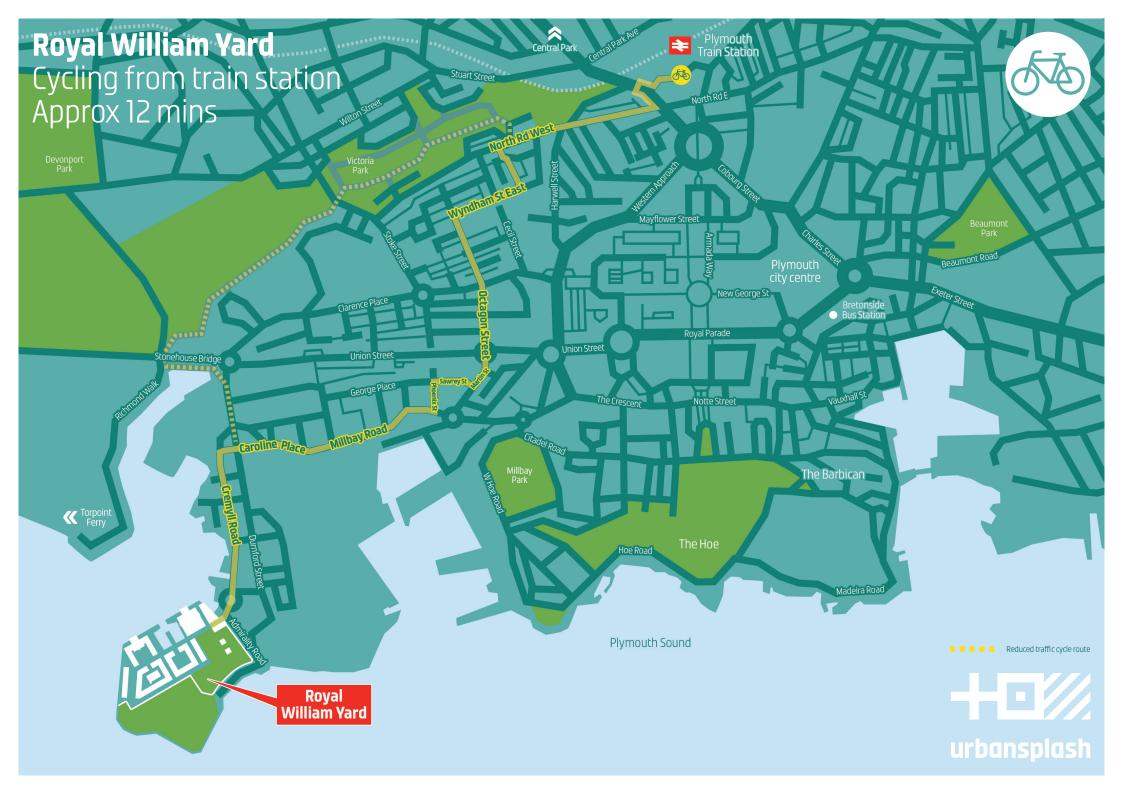


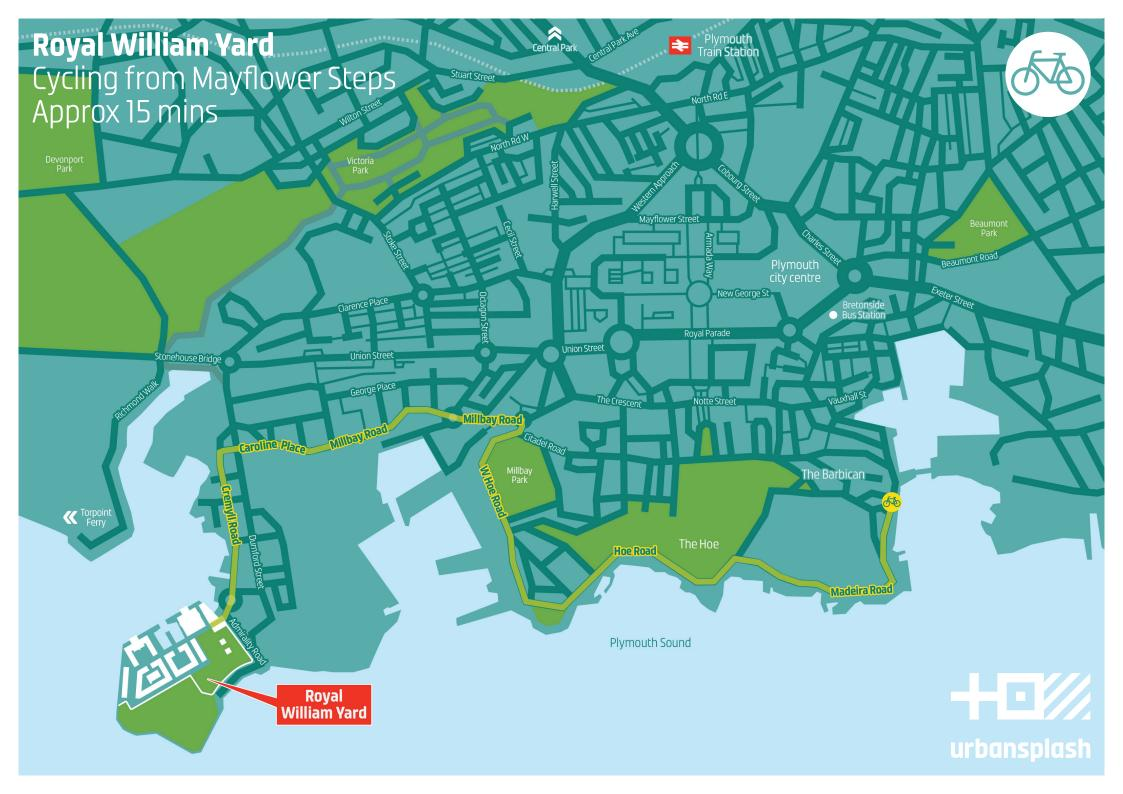
Getting to Royal William Yard Cycling







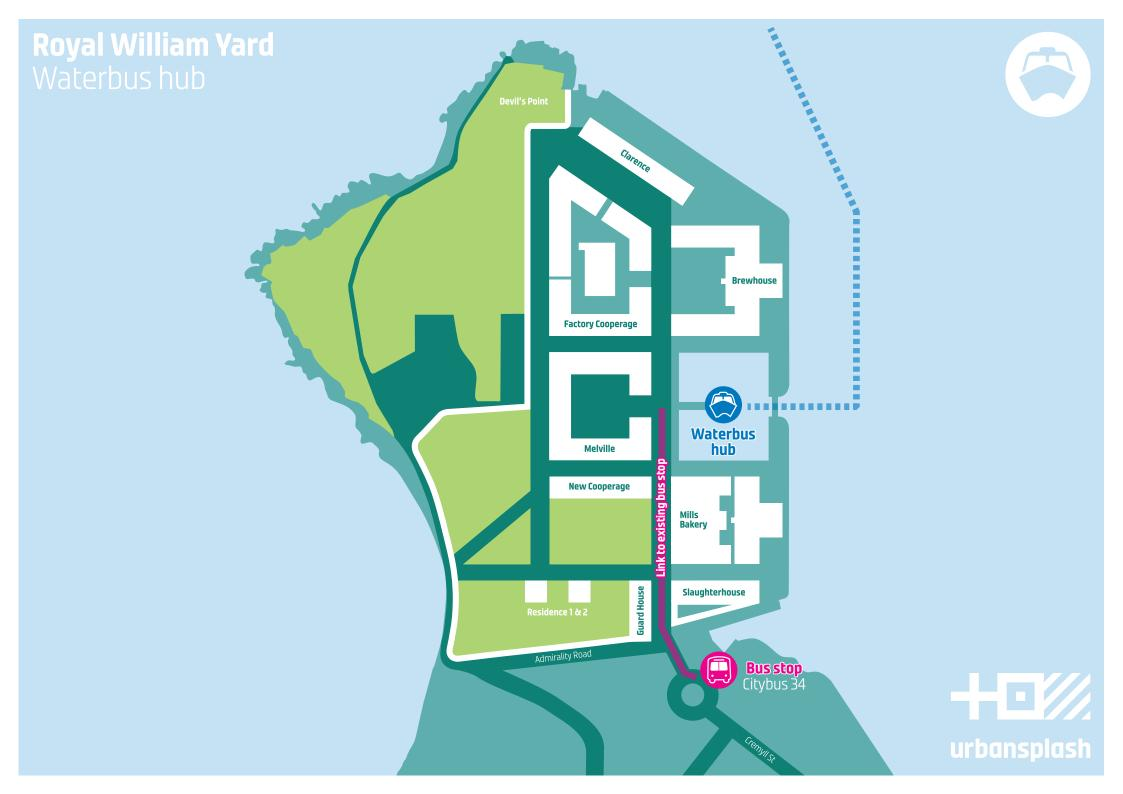






Getting to Royal William Yard Waterbus









Getting to Royal William Yard Walking









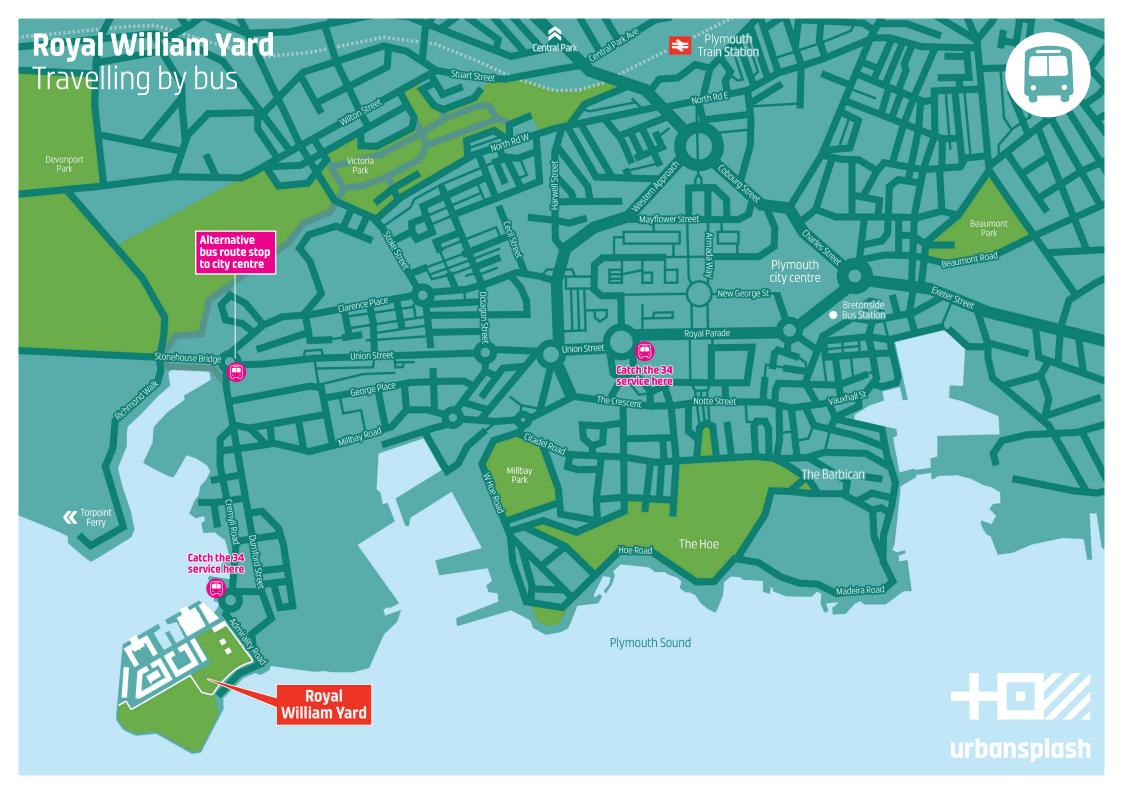
Getting to Royal William Yard Bus



Royal William Yard Travelling by bus Brewhouse Factory Cooperage Melville **New Cooperage** Mills Bakery Guard House Slaughterhouse Admirality Road Bus stop Citybus 34









Information about public transport in Plymouth can be found at www.travelinesw.com

Plymotion is a scheme that aims to make it easier for you to get around Plymouth by bus, by bike and on foot. Find out more at **www.plymouth.gov.uk/plymotion**

For local cycling routes and advice visit www.plymouth.gov.uk/cycling

An alternative cycling route planner can be found at **www.cyclestreets.net**

For more information about the South West Coast Path, visit www.plymouth.gov.uk/swcp

For information about visiting The Yard by bus, visit www.plymouthbus.co.uk/34

The latest bus timetables can also be found at www.plymouth.gov.uk/buses

A seasonal waterbus operates between Royal William Yard and the Barbican Mayflower Steps, near Plymouth city centre. Mooring are also available. More information can be found at www.royalwilliamyardharbour.co.uk/ferry.php

For national rail enquiries, including information about services to and from Plymouth, visit www.nationalrail.co.uk

Find car park locations in Plymouth at www.plymouth.gov.uk/carparks







